CITY PLANNING COMMISSION

927 - 10th Street, Suite 300 -SACRAMENTO, CALIFORNIA 95814

APPLICANT Spink Corporation - P.O. Box 2511, Sacramento, CA 95811

OWNER Harris, John K. & Nora L. - 6816 Gloria Drive, Sacramento, CA 95831

PLANS BY Spink Corporation - P.O. Box 2511, Sacramento, CA 95811

FILING DATE 9-14-84 50 DAY CPC ACTION DATE REPORT BY: GM:SQ

NEGATIVE DEC Ex. 15305(a) EIR ASSESSOR'S PCL NO 031-020-55;031-980-02,03

<u>APPLICATION</u>: Lot Line Adjustment to relocate common proprty lines between three parcels totalling 0.47+ vacant acres in the Single Family (R-1) zone.

LOCATION: Gloria Drive between Spinnaker Way and Peytona Way

PROJECT INFORMATION:

1974 General Plan Designation: Residential

1976 South Pocket Community

Plan Designation: Low density residential

Existing Zoning of Site: R-1
Existing Land Use of Site: Vacant

Surrounding Land Use and Zoning:

North: Single family; R-1

South: Vacant; R-1

East: Single family; R-1 West: Multiple family; R-1

Property Area:

20,484 square feet

Square Footage of Lots:

 $7,722 \pm \text{ sq. ft.}$, $6,360 \pm \text{ sq. ft.}$, $6,300 \pm \text{ sq. ft.}$

Topography:

Utilities:

Flat

Street Improvements:

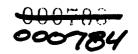
To be provided
To be provided

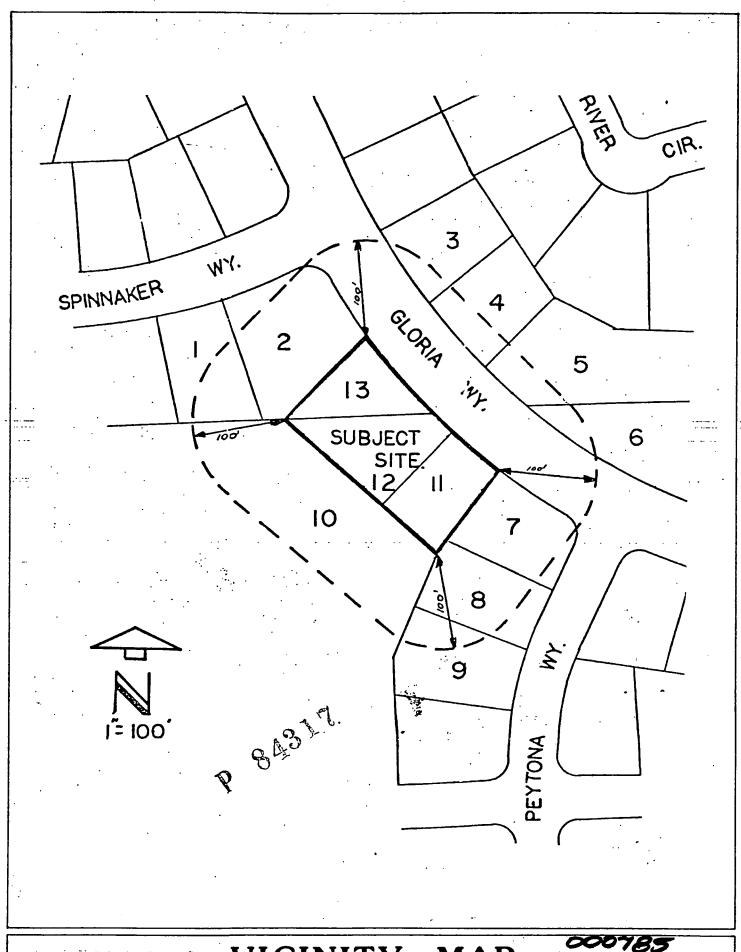
PROJECT EVALUATION:

- A. The subject site consists of three existing irregular shaped single family lots adjoining Gloria Drive in the South Pocket area. The proposed lot line adjustment will create three usable standard size single family lots.
- B. The proposed lot line adjustments were reviewed by the offices of City Engineering, Traffic and City Real Estate. There were no comments to the proposed lot line adjustment.

<u>ENVIRONMENTAL</u> <u>DETERMINATION</u>: The proposed lot line adjustment is exempt from environmental review, pursuant to State CEQA Guidelines (Section 15305(a)).

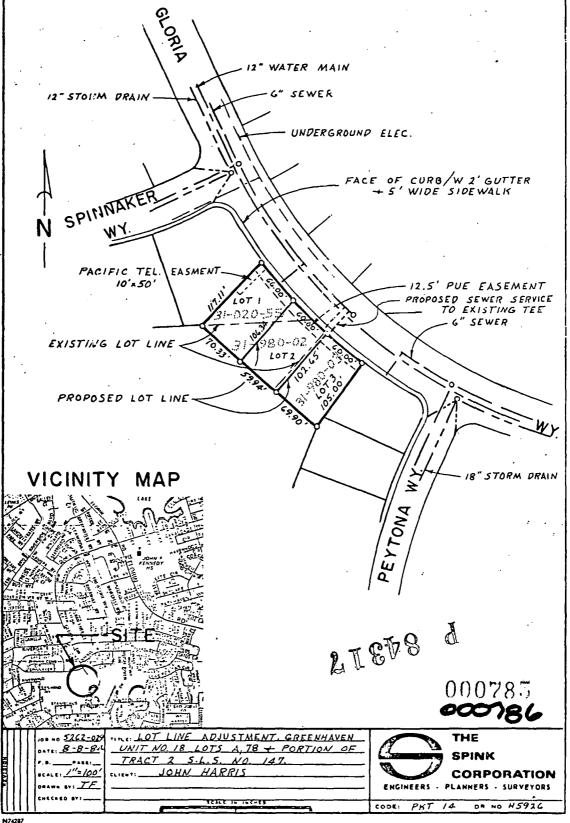
 $\underline{\mathtt{STAFF}}$ $\underline{\mathtt{RECOMMENDATION}}$: The staff recommends the Commission approve the lot line adjustment by adopting the attached resolution with conditions.





VICINITY MAP

000785 000784 LOT LINE ADJUSTMENT, GREENHAVEN
UNIT NO. 18 LOTS A, 78 & PORTION OF
TRACT 2 S.L.S. NO. 147



PARCEL 1

All that portion of Tract 2, as shown on the plat of "Swamp Land Survey No. 147," recorded in the office of the Recorder of Sacramento County in Book 6 of Maps, Map No. 36 and all that portion of Lot A, as shown on the plat of "Greenhaven Unit No. 18," recorded in the office of the Recorder of Sacramento County in Book 157 of Maps, Map No. 16-A, described as follows:

Beginning at the most Easterly corner of Lot 74, as said Lot is shown on the official plat of "Parkview Estates No. 1," recorded in the office of the Recorder of Sacramento County in Book 126 of Maps, Map No. 17; thence from said point of beginning along the Southerly boundary of said "Parkview Estates Unit No. 1," curving to the left on an arc 632.00 feet radius, said arc being subtended by a chord bearing South 39° 41' 18" East 66.00 feet; thence South 41° 52' 38" West 106.34 feet, to the boundary of said Lot A; thence along said boundary North 48° 55' 22" West 70.33 feet to the Southerly boundary of said "Parkview Estates Unit No. 1;" thence along the Southerly boundary of said "Parkview Estates Unit No. 1," North 44° 20' 37" East 117.11 feet to the point of beginning, containing 0.173 acres, more or less.

000805

84317

PARCEL 2

All that portion of Tract 2, as shown on the plat of "Swamp Land Survey No. 147," recorded in the office of the Recorder of Sacramento County in Book 6 of Maps, Map No. 36 and all that portion of Lot A and Lot 78 as shown on the plat of "Greenhaven Unit No. 18," recorded in the office of the Recorder of Sacramento County in Book 157 of Maps, Map No. 16-A described as follows:

Beginning at a point which bears North 50° 50' 37" West 60.00 feet from the most Easterly corner of said Lot 78; thence from said point of beginning South 41° 52' 38" West 102.65 feet to the Westerly boundary of said Lot; thence along said boundary North 48° 55' 22" West 59.94 feet; thence North 41° 52' 38" East 106.34 feet; thence curving to the left on an arc of 632.00 feet radius, said arc being subtended by a chord bearing South 45° 24' 08" East 60.00 feet to the point of beginning, containing 0.143 acres more or less.

000807



PARCEL 3

All that portion of Lot 78, as shown on the plat of "Greenhaven Unit No. 18," recorded in the office of the Recorder of Sacramento County in Book 157 of Maps, Map No. 16-A described as follows:

Beginning at the most Easterly corner of Lot 78, as said Lot is shown on the official plat of "Greenhaven Unit No. 18;" thence along the boundary of said Lot 78, South 36° 26' 08" West 105.00 feet to the Westerly boundary of said Lot; thence along the Westerly boundary North 48° 55' 22" West 69.90 feet; thence North 41° 52' 38" East 102.65 feet to the Northerly boundary of said Lot 78; thence curving to the left on an arc of 632.00 feet radius, said arc being subtended by a chord bearing South 50° 50' 37" East 60.00 feet to the point of beginning, containing 0.154 acres, more or less.



